

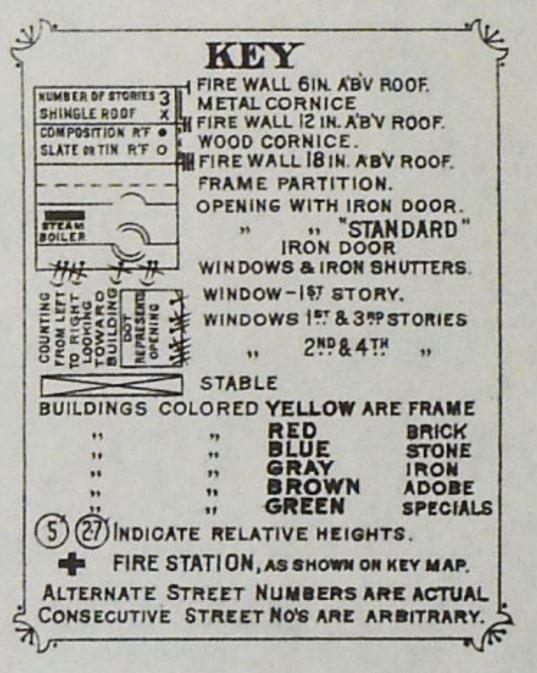
INDEX.

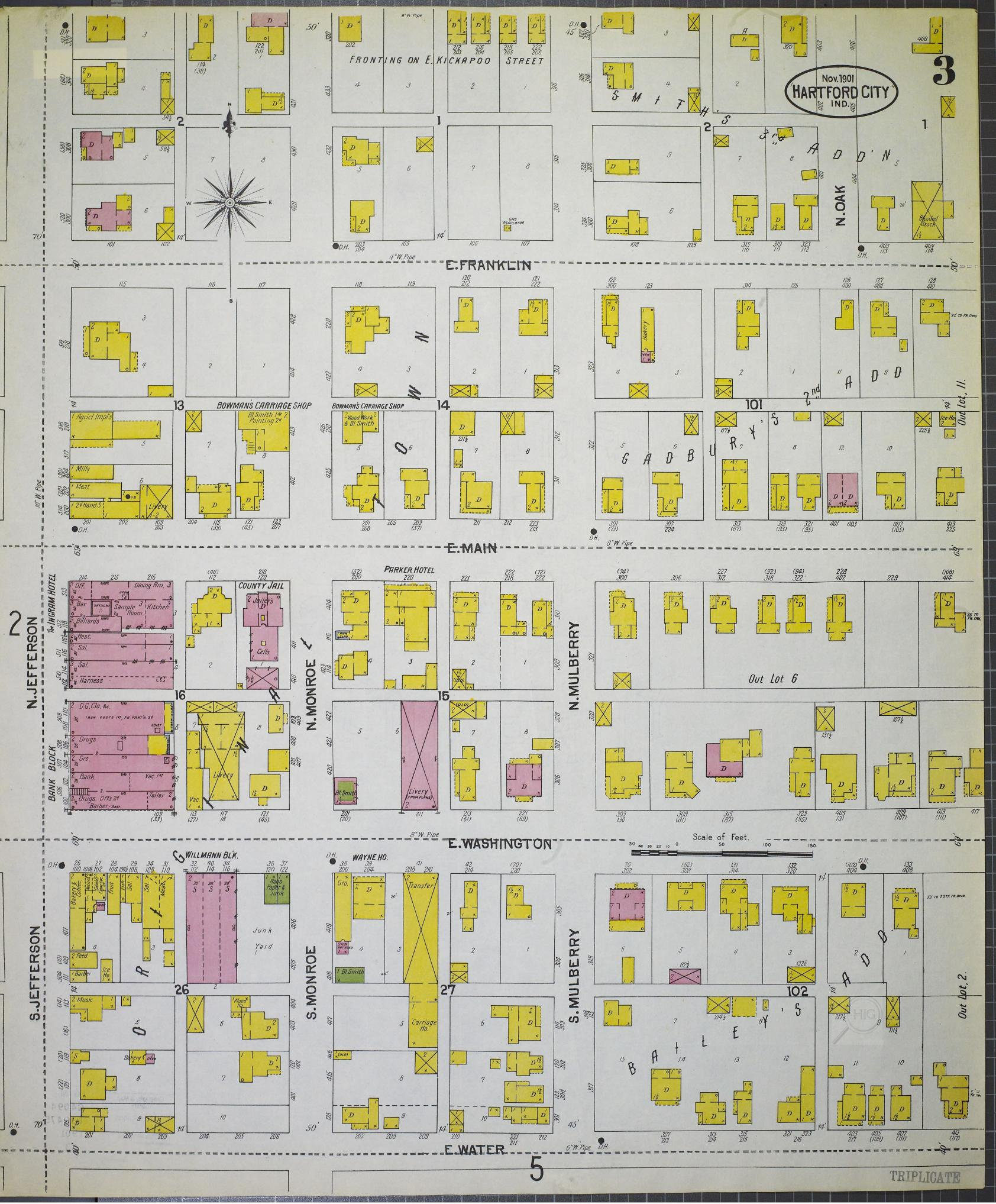
		SHEET	H R
STREETS.	S Water W	101-319 *4 Christian Church,	Hartford City Artificial Ice Co., 6 " " Glass Co., 12 " " Paper Co., 10 S
STREETS. SHEET Franklin, W.,			
A " " " G01-711 *7 Main, E., 100-415	3 Seventh, E.,	700-1003 8 Clelland Window Glass Co., 9	" " Glass Uo., 12 S
A Street	$\begin{array}{cccccccccccccccccccccccccccccccccccc$	1007_1115 *9 Cooley Diock,	10 St Tohn's Catholie Church
B G G " " "	8 Sheriden,near Jefferson, 10 Werber,		Inght and Power Co., of Sans Further Detter only of
B Street,	10 Sixin, P.,	ar Flanking 12 " & Co., Elevator, 7	High School, 4 Smith Block,
		Cottage Home Hotel, 2	
Mouroe N	3 Spring, S.,	County Court House,	
U Harrison, 0 11 G 100 195	3 " "	" Jail,	a Ingram Hotel,
	5		J Telegram, Printing, 2
		D	Johnston Glass Co., The, 8 Telegram, Printing,
1300 1610 *	^{*5} Van Oleve, W.,near Walnut 4	Dekeyser Milling Co	Tudor, S., & Co., Vinol. Founday, P Typer Block,
5.5	11	Diamond Flint Glass Co., 15	L Tyner Block,
" "		ALS. Demolt Block	L. E. & W. R. R. Pass. Station, 6 U
	3 Wabash Ave.,	Dunkard Church,	B " " " Freight Depot, 12 Union Hotel 2
101 292 #9 11 1200 1611	S Walnut, N.,	Dunkard Ondron,	
" $W_{1}, \dots, 100-321$ 4 " $U_{1}, \dots, 101-325$ 2 " U_{2} " $U_{1}, \dots, 100-1011$		T. T.	M U. B. Church,
Commercial, E., $100-223$ 5 "S., $100-120$ *2 101 105 *2	" S."		4 Mercer Lumber Co.'s Planing-mill, 8 V
$\begin{array}{cccccccccccccccccccccccccccccccccccc$	4 " "		
1 1 1 1 1 1 1 1 1 1 1 1 1 1 1 1 1 1 1	[*] Washington, E., 100-417 3 B	Evang, Luth. How Church,	2 Mock, J. F., F'ndry & Machw'ks., 5
F " "	1 11 11 602-819 6 Bank Block		W
Fifth, E.,	2 100 292 9 Disabland Co Glas		N Wayne Ho., 3
$\begin{array}{cccccccccccccccccccccccccccccccccccc$	11 " "	r Farm, 12	2 National Rolling-mill,
" W.,	" "	Shop, 3 First Presbyterian Church,	Wesleyan M. E. Church, 7
Fourth, E.,	100 419 #5 D-issas Ploals	····· 2 G	Berker Hatel 3 Willman Block, 3
$\begin{array}{cccccccccccccccccccccccccccccccccccc$		G	Parker Hotel,
Franklin, E.,	419-736 6 C	Grace M. E. Church,	2 P. C. C. & St. L. R. R. Stations, 7 "Lumber Co.,
" W.,	7 (W 100-330 *2 Central Public Scho	ool,	2 P. C. C. & St. L. R. R. Stations, 7 Bumber Co.,
" "	// ··· ·······························		

*Indicates only one side of Street shown.

TRIPLICATE

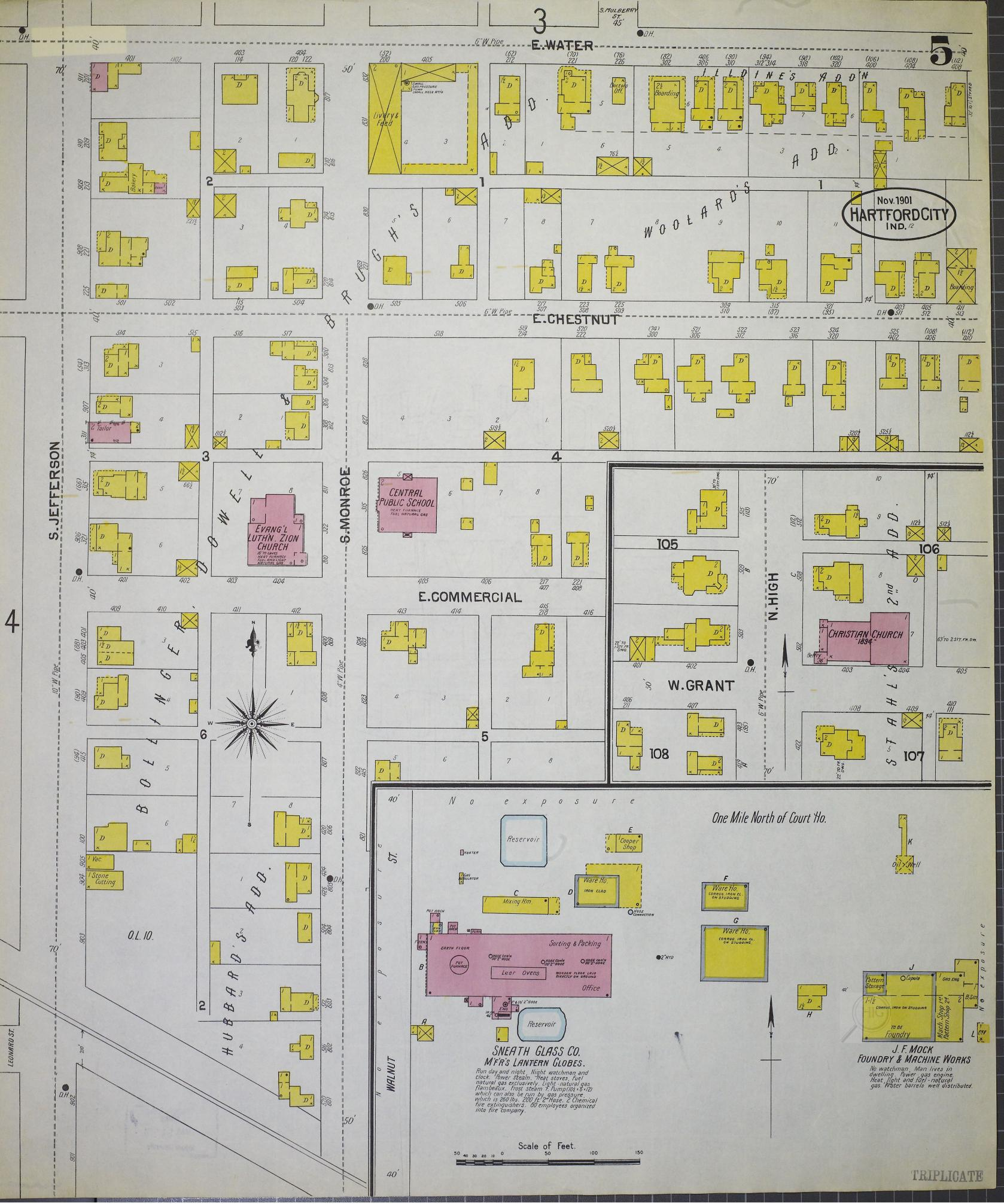
Digitized from the Indiana University Map Collection by Historical Information Gatherers, Inc.





Digitized from the Indiana University Map Collection by Historical Information Gatherers, Inc.

www.historicalinfo.com



Digitized from the Indiana University Map Collection by Historical Information Gatherers, Inc.

www.historicalinfo.com

